WELCOME

The purpose of today's meeting is to:

- » Provide an update on the Program
- » Discuss 2016 construction projects
- » Provide details on potential construction impacts and detours in the area
- » Provide an update on the I-29/I-480/West Broadway Interchange, including alternatives developed to date





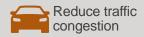
PROGRAM OVERVIEW

PROGRAM GOALS

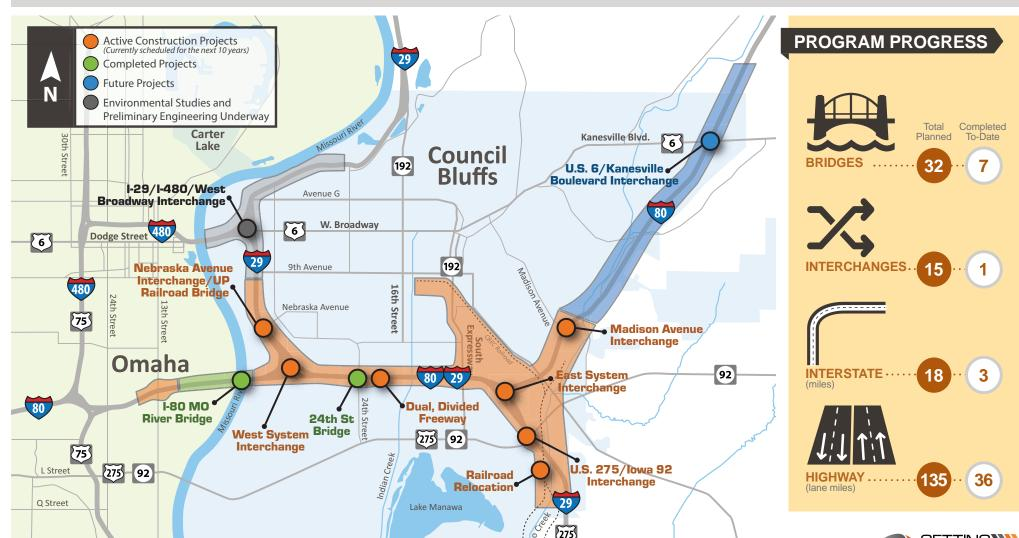
*PROJECT MARKERS ARE REPRESENTATIONAL AND DO NOT ENCOMPASS FULL PROJECT AREAS.







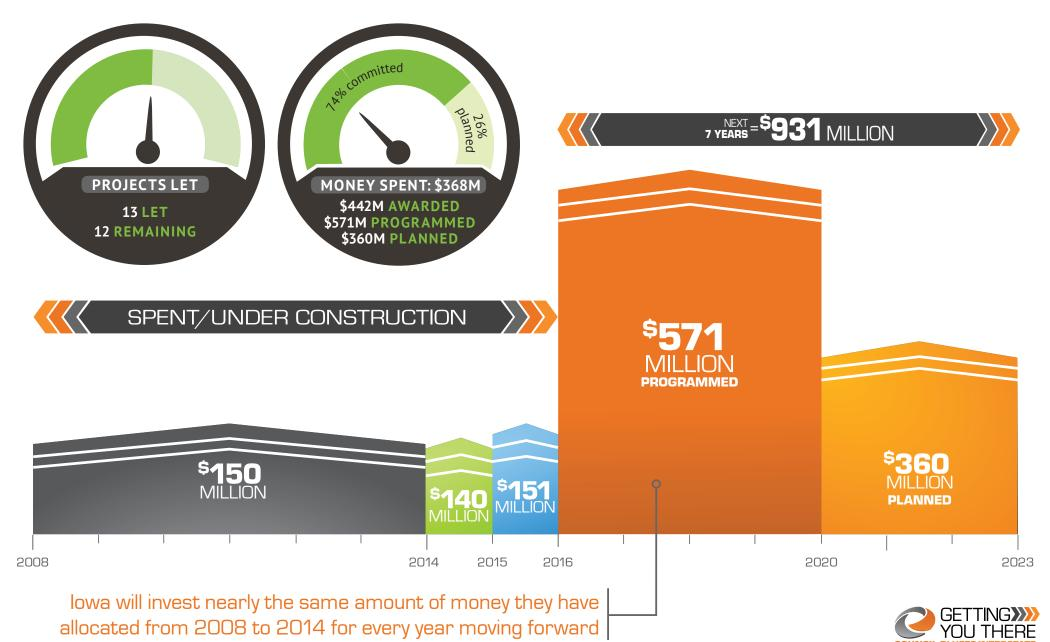








IOWA DOT'S LARGEST HIGHWAY FUNDING EFFORT



2015 IN REVIEW

BY THE NUMBERS

The Council Bluffs Interstate System Improvement Program has been active since 2008. The statistics on this page give a snapshot of the magnitude of work completed in 2015.



75.000

Square yards of concrete paving 198,000



Square feet of bridge deck poured



11.000

Linear feet of

7.500 to-date

reinforcina steel

On going construction south of the I-29 and U.S. 275/lowa 92 Interchange.

4,200 Tons of structural steel for bridges

350

2,300,000



1,800 to-date retaining wall



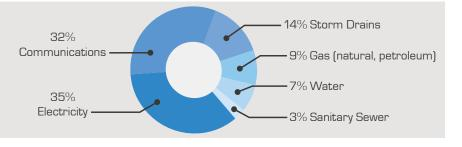
17,000



concrete

UTILITY TYPES TO BE CLEARED (REMOVED OR **RELOCATED**) **FOR HIGHWAY** CONSTRUCTION

- 1 291,200 linear feet of utilities impacted
- Over 1,400 utility conflicts
- \$9.3M spent to-date by lowa DOT to relocate utilities







EAST SYSTEM INTERCHANGE

Reconstruction of the East System Interchange will address capacity needs, improve safety and correct functional design issues.

Project highlights will include:

- » Reconstruction to allow for the straightening of the I-80 alignment.
- » Elevation of highway segments to improve efficiency.
- » Reduction of necessary lane changes.
- » Elimination of I-29 left-hand entrance and exit ramps.

Construction began in summer 2014 and will be completed in summer 2021.



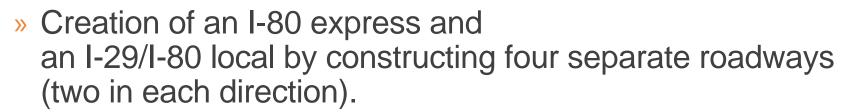




The dual, divided freeway will improve the overall efficiency of the transportation network.

Project highlights will include:

» Separation of through traffic on I-80 from traffic on I-29 destined for Council Bluffs.



Construction is anticipated to be completed in summer 2021.





RAILROAD RELOCATION

The Railroad Relocation project consolidates the CBEC and BNSF railroad operations into a new common corridor west of Mosquito Creek under I-29 and IA 92.

Project highlights include:

- » Improvement to operations at the South Expressway interchange.
- » Reduction of roadway/railway conflicts.
- » Elimination of numerous at-grade rail crossings and the CBEC corridor that bisects Lewis Central High School.
- » Provision of more efficient railroad operations, allowing select BNSF trains to bypass Council Bluffs.

Construction is anticipated to take place from fall 2015 until early 2017.







WEST SYSTEM INTERCHANGE

The West System Interchange project will provide for efficient and safe vehicle movement on both I-29 and I-80 systems.

Project highlights include:

- » An increase in the number of travel lanes for both I-80 and I-29.
- » Reduction of necessary lane changes.
- » Construction of a new overpass and surface-level highway lanes.
- » Dedicated lanes for through I-80 westbound traffic.
- » Elimination of I-29 left-hand entrance and exit ramps to I-80.

Construction is anticipated to be completed in 2019.







U.S. 275/IOWA 92 INTERCHANGE

The U.S. 275/Iowa 92 Interchange project will replace aging bridge and highway infrastructure, bringing it up to current design standards, and accommodate the consolidation of railroad lines.

Project highlights include:

- » Consolidation of railroad operations into a common corridor.
- » Construction of new roadway embankments, walking trail and bridge structures.
- » Removal and reconstruction of six bridges.

Construction began in summer 2014 and will be completed in fall 2019.







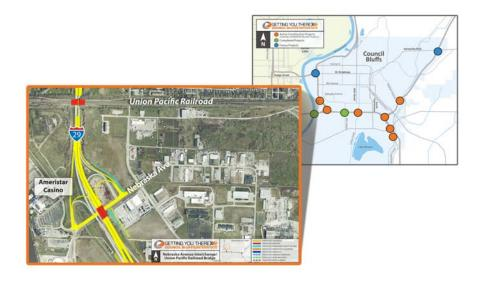
NEBRASKA AVENUE INTERCHANGE/ UNION PACIFIC RAILROAD BRIDGE

The Nebraska Avenue Interchange is being reconstructed to meet current design standards and capacity needs.

Project highlights include:

- » Reconstruction of the folded diamond interchange.
- » Realignment of Nebraska Avenue interchange with I-29.
- » Reconstruction of Union Pacific Railroad Bridge.

Construction is anticipated to begin in 2017 and will be completed in fall 2021.







MADISON AVENUE INTERCHANGE

The Madison Avenue Interchange is being reconstructed to meet current design standards and capacity needs.

Project highlights include:

- » Construction of the tight urban diamond interchange.
- » Reconstruction of bridges over Madison Avenue.
- » Construction of longer acceleration lanes when merging onto I-80.

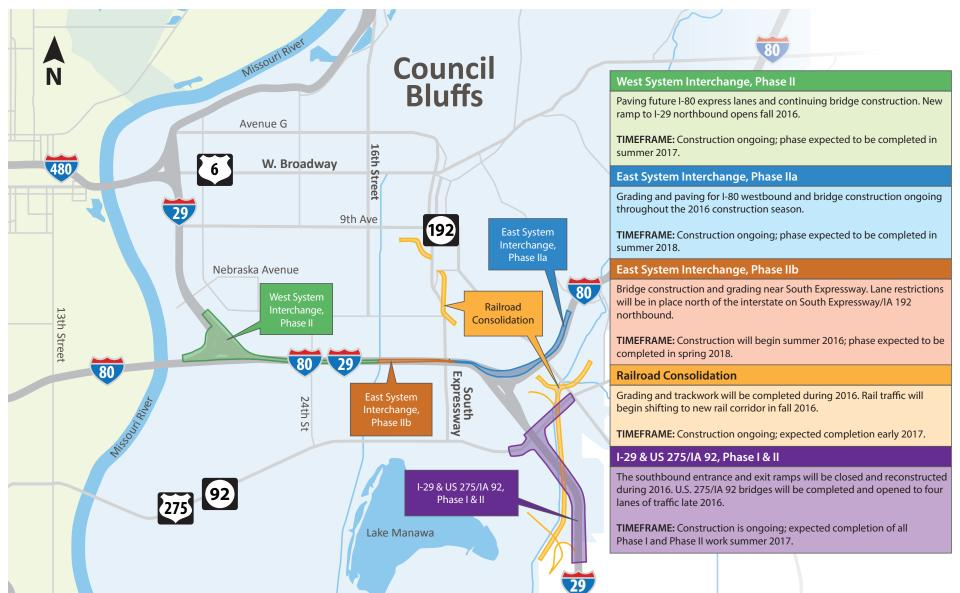
Construction is anticipated to begin in 2019 and will be completed in 2022.







2016 CONSTRUCTION PROJECTS







What can you expect during the construction season?







Dust



Large equipmentand materials



Increase truck/traffic hauling operations



Traffic impacts



Lane shifts



Lane closures and overnight interstate closures

For any issues regarding construction impacts, please email us at info@CouncilBluffsInterstate.com or call us at 712.326.3712.





I-29 AND U.S. 275/IOWA 92 INTERCHANGE 2016 CONSTRUCTION AND TRAFFIC MOVEMENTS





- In late spring 2016, I-29 southbound traffic will be routed in a two-way, two lane configuration with northbound traffic.
- » The I-29 southbound on-ramp at U.S. 275/ Iowa 92 will close at that time until late fall.
- » I-80 westbound to I-29 southbound traffic wanting to exit at U.S. 275/IA 92 will need to follow the detour beginning late spring 2016.

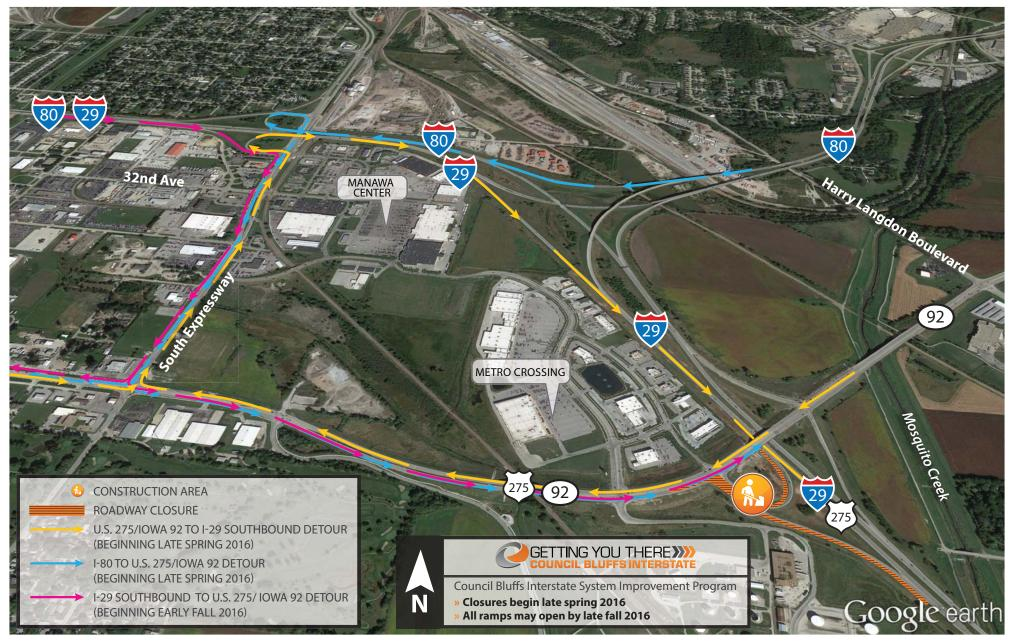


- In early fall 2016, the U.S. 275/lowa 92 southbound off-ramp will be closed for approximately three months for reconstruction.
- By the end of 2016, I-29 southbound traffic will be shifted to the new permanent pavement. The off-ramp will reopen and traffic on U.S. 275/lowa 92 will open to two lanes in each direction.



I-29 AND U.S. 275/IOWA 92 INTERCHANGE 2016 DETOUR



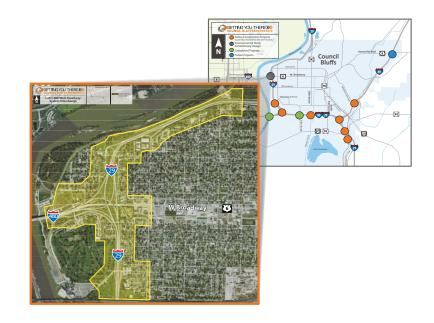




I-29/I-480/WEST BROADWAY SYSTEM INTERCHANGE

Reconstruction will address capacity needs, improve safety, and correct functional design issues.

Currently conducting environmental studies and conceptual design to identify a single preferred alternative. Funding sources and a construction schedule have not been determined.



Project Development Milestones	2016	2017	2018	2019	2020
Environmental Studies					
Interim Project: Construction					
Project Design		X			
Right-of-Way Acquisition			(†)	> >>>	
Anticipated Construction Start					0

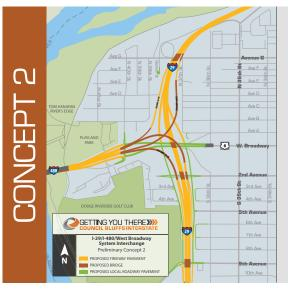




I-29/I-480/WEST BROADWAY SYSTEM INTERCHANGE DESIGN CONCEPTS



- » Fully directional system interchange between I-29 and I-480
- » Combined interchange between 9th Ave, 2nd Ave, West Broadway, and Ave G, providing direct access (via one-way frontage roads) between West Broadway and I-29
- » Access between 9th Ave and I-480 provided by one-way frontage roads and West Broadway
- » Interchange at 40th St with direct access to I-480 and West Broadway
- » No interchange access provided at 35th St



- » Fully directional system interchange between I-29 and I-480
- » Combined interchange between 9th Ave, 2nd Ave, and West Broadway, providing direct access (via one-way frontage roads) between West Broadway and I-29 to and from the south. Direct ramps are provided between West Broadway and I-29 to and from the north.
- » Interchange at 40th St with direct access to I-480 and West Broadway
- » Direct access between I-480 and 9th Ave
- » No interchange access provided at Ave G or 35th St





BENSON ST/AVE D TO NORTH 38TH ST/AVE B INTERIM IMPROVEMENTS

» Extend Benson St from Ave D to the intersection of North 38th St/Ave B

» Connect Avenue C to Benson St extension





NEAR 24TH STREET DUAL, DIVIDED FREEWAY SIGNAGE

Although the Dual, Divided Freeway will not be completed until 2021, changes to interstate signage will become evident as phases are completed. Shown below are renderings of the overhead signs near the 24th Street off ramps.

ORIGINAL: 24TH STREET



FUTURE: 24TH STREET





NEAR SOUTH EXPRESSWAY



DUAL, DIVIDED FREEWAY SIGNAGE

Although the Dual, Divided Freeway will not be completed until 2021, changes to interstate signage will become evident as phases are completed. Shown below are renderings of the overhead signs near the South Expressway off ramps.

ORIGINAL: SOUTH EXPRESSWAY



RE: SOUTH EXPRESSWAY





WORK ZONE SAFETY



Every year, motorists cause **350** work zone crashes in lowa.

With nearly one work zone accident occurring every day, don't let today be YOUR day.

- » Slow down.
- » Stay alert.
- » Obey the signs.

- » Keep your distance.
- » Pay attention.

EXPECT THE UNEXPECTED!





Stay informed...we have tools and resources to keep you and your patrons moving during construction.

- » Program website.
- » Email and text alerts.
- » Program newsletter.
- » Program resources to display in your business/organization.







SIGN UP FOR TRAFFIC ALERTS

GETTING YOU THERE... AN AHEAD... AVOID THE TRAFFIC!

Iowa DOT's 511 Information System allows you to receive real-time traffic updates:



» 511 is on social media.





» Download the mobile app.



» Sign up for personalized text or email alerts at www.511ia.org.



» Sign up for 511 alerts at today's meeting.



GET INVOLVED

PLAN AHEAD... AVOID THE TRAFFIC!

To stay informed on project developments or learn about upcoming public events:

VISIT THE PROGRAM WEBSITE:

www.CouncilBluffsInterstate.lowaDOT.gov

FOLLOW US ON SOCIAL MEDIA: f You Tube 8+











VISIT THE PROGRAM OFFICE:

Mall of the Bluffs 1751 Madison Avenue, Suite 750 Council Bluffs, IA 51503

Open 8:00 a.m.-5:00 p.m. Monday-Friday (Enter on the east side of the Mall; parking is located on the east side of the Dillard's Clearance Store.)

EMAIL US:

info@CouncilBluffsInterstate.com

CALL US:

712.326.3712

